

Neighbourhood Development Plan: Maps

'Our Community... Our Plan'

Document:

WNDP 7

Watlington Parish Council

25 September 2017



This page intentionally left blank

Page 1 of 16 WNDP 7



Maps

Мар	1: Designated Neighbourhood Plan Area	1
Мар	2: Development history of Watlington town	2
	3: Areas with special designations – built environment	
	4: Areas with special designations – natural environment	
Map	5: Selected Sites	5
	6: Areas to be designated as Local Green Spaces	
	7: Key Places	
	8: Watercourses	
	9: 2013 SHLAA sites	
-	10: Development sites	
•	11: Retail premises – A1 and A3	
•	12: Public Rights of Way	
	13: Suggested for walking routes to neighbouring villages	

All maps contain Crown Copyright Data ©, Crown Copyright and Database Right [2012] and have been prepared by Watlington Parish Council under the PSMA agreement 0040083989. These maps may not be reproduced in any form without explicit approval from Ordnance Survey Limited and Watlington Parish Council.

Map 4 contains flood zone mapping provided by the Environment Agency under the Open government Licence.

Map 12 contains Public Rights of Way data derived from the Oxfordshire Definitive Map. The routes of the paths shown on map 12 are indicative, and include only paths within or connecting to the Parish of Watlington. The Definitive Map is available online at

https://www.oxfordshire.gov.uk/cms/content/definitive-map-and-statement-online



This page intentionally left blank

Page 3 of 16 WNDP 7



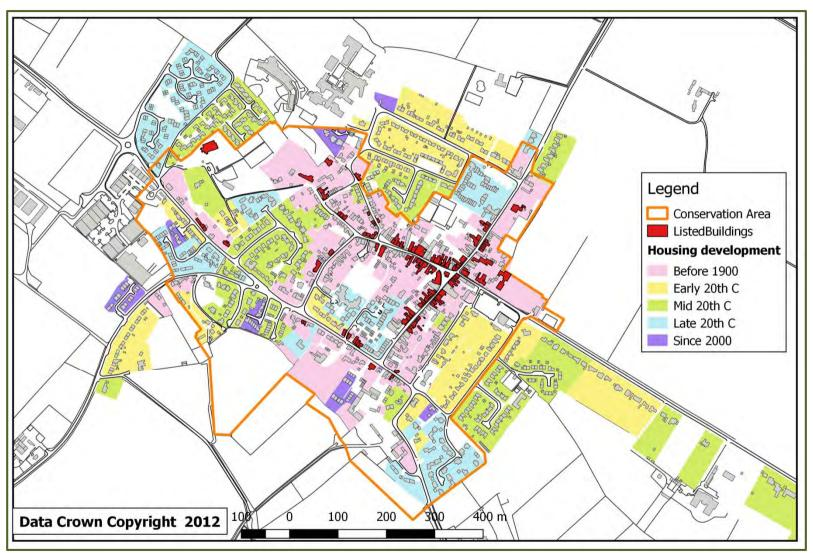
Map 1: Designated Neighbourhood Plan Area



Page 1 of 15 25/09/2017



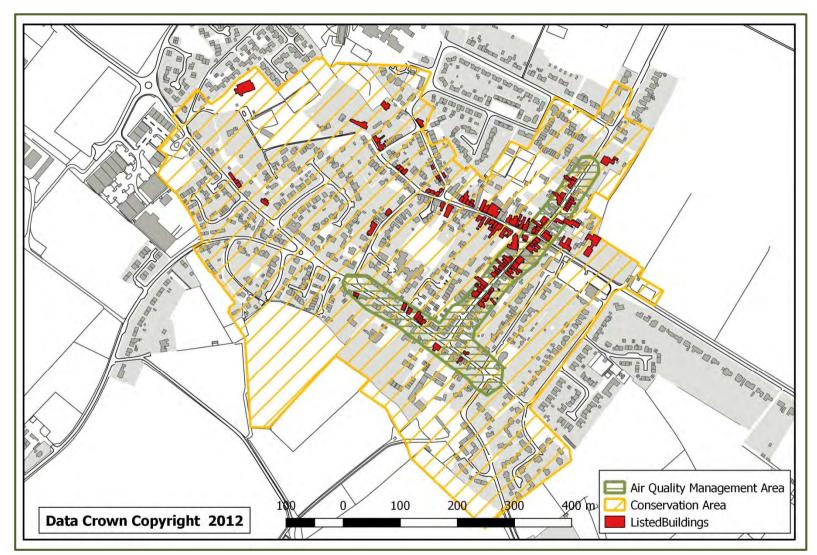
Map 2: Development history of Watlington town



Page 2 of 15 25/09/2017



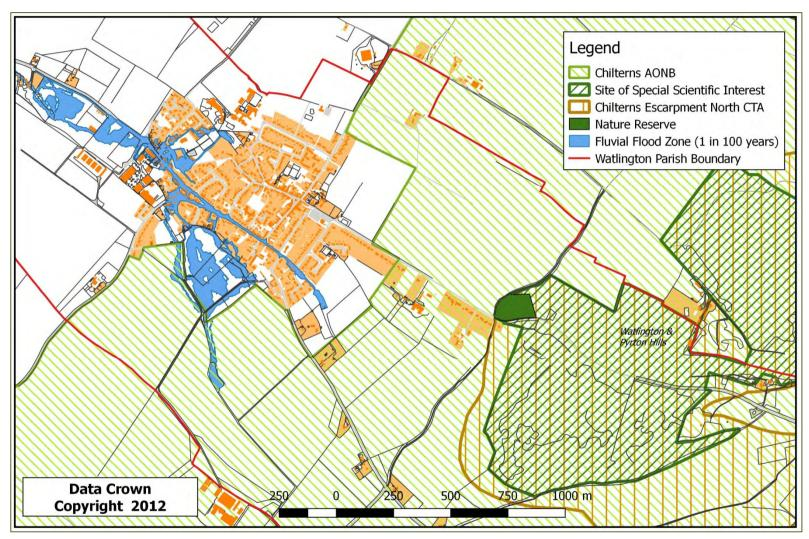
Map 3: Areas with special designations – built environment



Page 3 of 15 25/09/2017



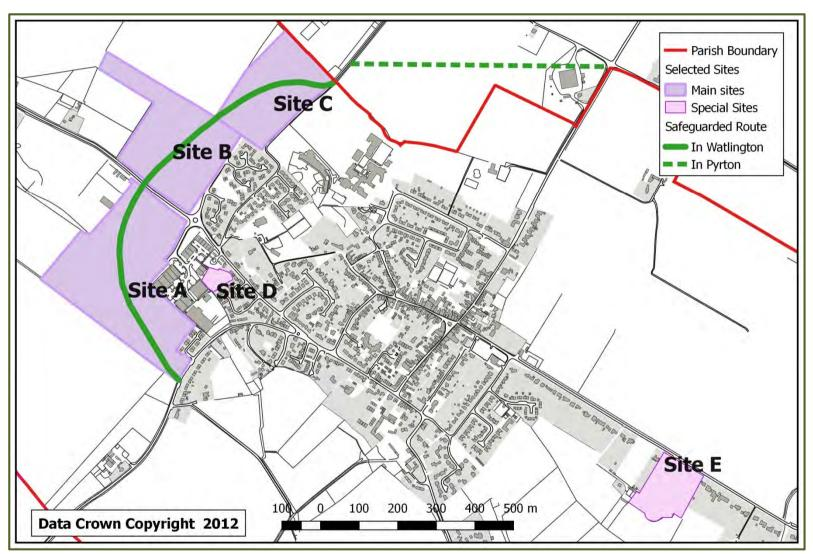
Map 4: Areas with special designations – natural environment



Page 4 of 15 25/09/2017



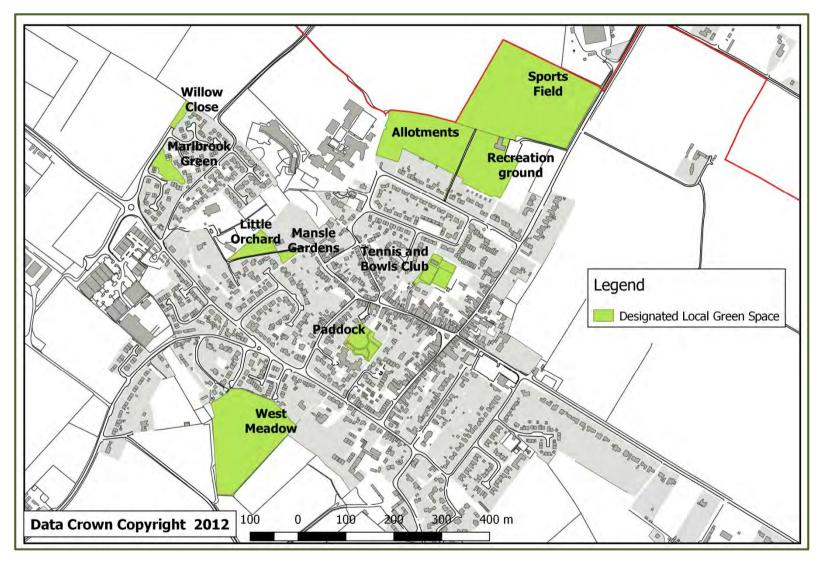
Map 5: Selected Sites



Page 5 of 15 25/09/2017



Map 6: Areas to be designated as Local Green Spaces



Page 6 of 15 25/09/2017



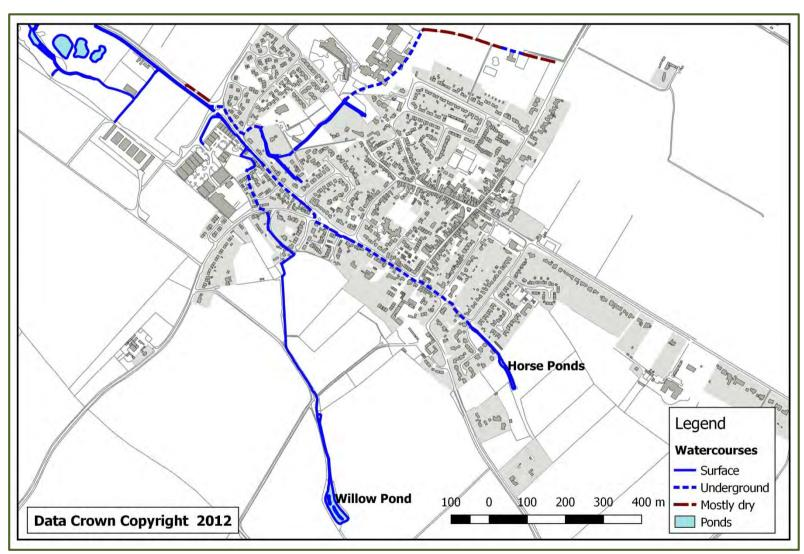
Map 7: Key Places



Page 7 of 15 25/09/2017



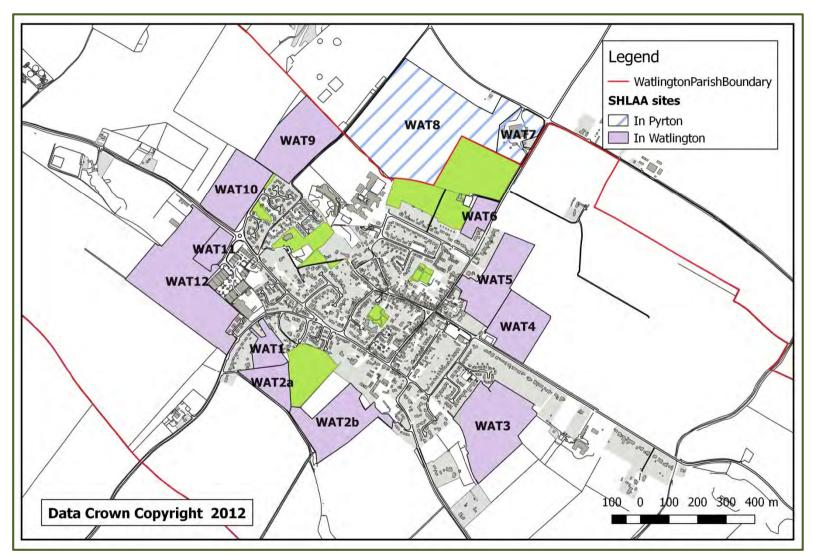
Map 8: Watercourses



Page 8 of 15 25/09/2017



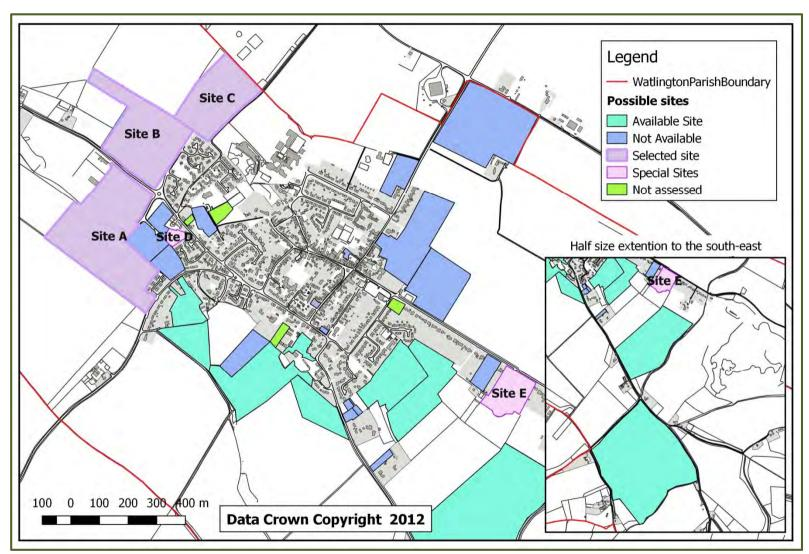
Map 9: 2013 SHLAA sites



Page 9 of 15 25/09/2017



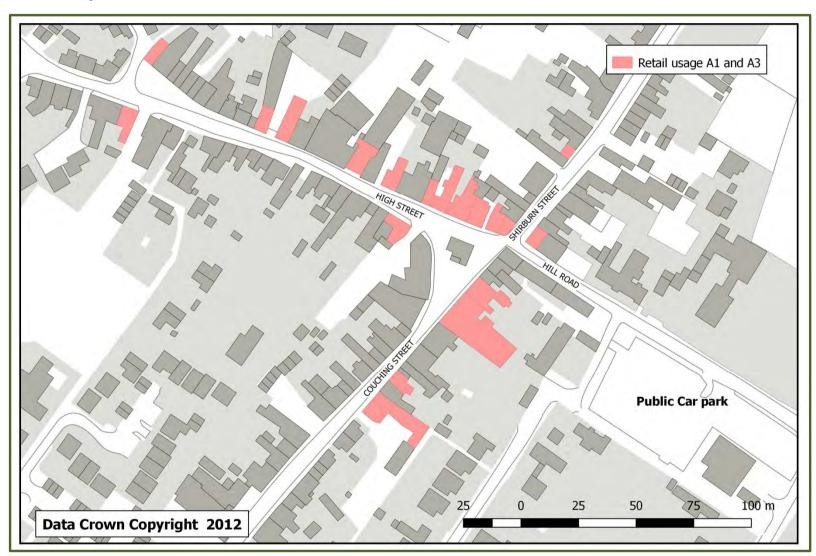
Map 10: Development sites



Page 10 of 15 25/09/2017



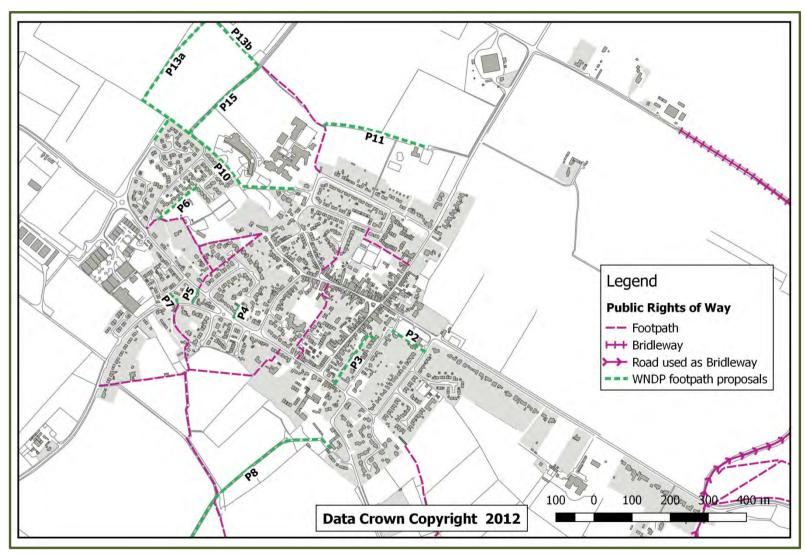
Map 11: Retail premises – A1 and A3



Page 11 of 15 25/09/2017



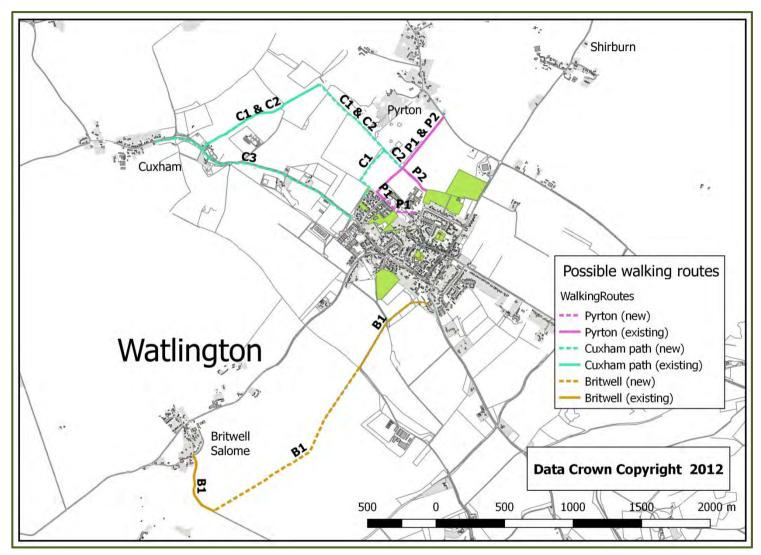
Map 12: Public Rights of Way



Page 12 of 15 25/09/2017



Map 13: Suggested for walking routes to neighbouring villages



Page 13 of 15 25/09/2017